

An ISO 3297: 2007 Certified Organization

Volume 3, Special Issue 4, March 2014

National Conference on Recent Advances in Civil Engineering (NCRACE-2013)

During 15-16 November, 2013

Organized by

Department of Civil Engineering, North Eastern Regional Institute of Science and Technology, Nirjuli, Itanagar, Arunachal Pradesh, India.

Weighted Mean Distance – An Index to Measure Suitability of Geographical Location of PHCs

Rajendra D. Patil¹, Dr. Arun Kumar Dwivedi²

Assistant Professor in Civil Engineering, R.C.Patel Institute of Technology, Shirpur, Dist. Dhule (MS), India, 425405¹

Principal, K.V.N.Naik Institute of Engineering Education & Research, Canda Corner, Nashik (MS), India, 422002²

ABSTRACT: The establishment of Primary Health Centres in India started as early as in 1952, and over the last six decades it has undergone several changes to meet the increasing demand for health care services. Until the eighth Five Year Plan, the emphasis was on the expansion of the health care establishment. However, during the eighth and subsequent plans the emphasis was mainly on consolidation of existing health infrastructure rather than on expansion. The trust has been on qualitative improvement in the health services through strengthening of physical facilities like provision of essential equipment, and consumables, construction of buildings and staff quarters, of medical and paramedical staff and in-service training of staff.

The location of the primary health center with respect to the various villages in its functional area is an important aspect. Its suitability in this context depends upon the transport infrastructure in the region. In this paper a study is conducted of all the primary health centers of Dhule taluka of Dhule district of Maharashtra state of India. The weighted mean distance is proposed as an index. The parameter "weighted mean distance indices" are compared with the "composite indices" for the different primary health centers, which are based on different technical and social dimensions. This parameter may be used for redistribution of villages among the primary health centers or introduction of new primary health centers to support the increasing population in villages.

KEY WORDS: Composite Index, Facility Management, Functional Audit, Primary Health Center, Weighted Mean Distance

I. INTRODUCTION

Primary Health Centers (PHCs) are the corner stone of rural health services. A typical PHC covers a population of 20,000 in hilly, tribal, or difficult areas and 30,000 populations in plain areas with 4-6 indoor/observation beds [ix]. It acts as a referral unit for 6 sub-centers and refer out cases to CHC (30 bedded hospital) and higher order public hospitals located at sub-district and district level. The performance of PHCs can be assessed against the set norms and standards laid down at national, state and sometime specifically at local levels. In order to provide optimal level of quality health care, a set of standards are being recommended for PHCs to be called Indian Public Health Standards (IPHS) for PHCs [x]. The launching of National Rural Health Mission (NRHM) has provided this opportunity. The setting standards are a dynamic process. Currently the IPHS for PHCs' has been prepared keeping in view the resources available with respect to functional requirement for PHCs with minimum standards such as building manpower, instruments, and equipments, drugs and other facilities etc [vi]. The overall objective of IPHS for PHC is to provide health care that is quality oriented and sensitive to the needs of the community. It has been defined as an essential health care which should be based on practical, scientifically sound and socially acceptable methods and technology. It should be made universally accessible to the individuals and the family in the community through their full participation. It is to be made available at a cost



An ISO 3297: 2007 Certified Organization

Volume 3, Special Issue 4, March 2014

National Conference on Recent Advances in Civil Engineering (NCRACE-2013)

During 15-16 November, 2013

Organized by

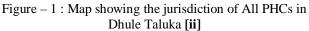
Department of Civil Engineering, North Eastern Regional Institute of Science and Technology, Nirjuli, Itanagar, Arunachal Pradesh, India.

which the community can afford to maintain at every stage of its development in a spirit of self-reliance and self-determination. PHC is the first level of contact of the individuals, the family and the community with the national health system bringing health care as close as possible to where the people live and work. It constitutes the first element of the process of continuing health care, and this should get full support from the rest of the health system [**v**].

The health care system in India, at present, has a threetier structure. The first tire, is the primary tire, has been developed to provide health care services to the vast majority of rural people. The primary tire comprises three types of health care institutions: Sub Centre (SC), Primary Health Centre (PHC) and Community Health Centre (CHC). The rural health care infrastructure has been developed to provide primary health care services through a network of integrated health and welfare system. India is a signatory to the Alma Ata Declaration of 1978 and was committed to attaining the goal of "Health for All by the Year 2000 A.D" through the universal provision of primary health care services [vii]. Normally, the location of the PHC is based on the availability of the other necessary infrastructure in and around the village selected for it, but in many of the cases it is observed as a political decision. In fact, it should be selected on the basis of the availability and condition of transport infrastructure and the populations of the attached habitat.

II. DESCRIPTION OF RESEARCH AREA

The Dhule taluka of Dhule district of Maharashtra state, India is considered for study. Dhule is located at 20.9°N 74.78°E and lies in the Khandesh region, which forms the northwest corner of Deccan Plateau. The district is bounded by Gujarat State on west and by Madhya Pradesh on north along with Nandurbar, on east and south by Jalgoan and Nasik respectively. The Dhule taluka is one of the four talukas of Dhule district. There are 10 PHCs in Dhule taluka. The location of the different PHCs and their jurisdiction is shown in Figure 1. The demographic description of these PHCs is given in Table 1.[**ii**]



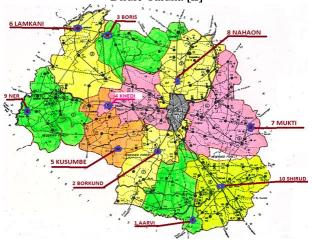


Table – 1 : Demographic Description of PHCs [ii]

| Sr | РНС | Number of Villages under PHC | Population of All Villages |
|----|---------|---------------------------------|-------------------------------|
| 1 | Aarvi | 14 | 38211 |
| 2 | Boris | 11 | 32301 |
| 3 | Borkund | 13 | 26706 |
| 4 | Kheda | 12 | 34229 |
| 5 | Kusumba | 13 | 27300 |
| 6 | Lamkani | 13 | 26009 |
| 7 | Mukti | 22 | 63122 |
| 8 | Nagaon | 11 | 29950 |
| 9 | Ner | 11 | 28007 |
| 10 | Shirud | 12 | 30821 |
| | Total | 132 | 336656 |

III. METHODOLOGY

Each primary center covers number of villages around it. The population and the distance of each village from the PHC center exhibit the suitability of location of that PHC center with respect to the overall population of villages. The weighted mean distance is calculated as index for it. The higher the weighted mean distance indicates the unsuitability of location. The distance in tar road is given



An ISO 3297: 2007 Certified Organization

Volume 3, Special Issue 4, March 2014

National Conference on Recent Advances in Civil Engineering (NCRACE-2013)

During 15-16 November, 2013

Organized by

Department of Civil Engineering, North Eastern Regional Institute of Science and Technology, Nirjuli, Itanagar, Arunachal Pradesh, India.

as weight 1.00 in calculation and the WBM/Kachha road is given weight 2.00, as the vehicle speed is assumed half in WBM/Kachha road as compared to bitumen road. The sample calculation showing the calculation of weighted mean distance for PHC -1 is shown in Table -2.

| Table – 2 : Sample Calculation of Weighted Mean | |
|---|--|
| Distance for PHC-1 | |

| Sr.N o. | Name of Village | Populat ion | Kach ha Road ''Km '' | Pak ka Roa d ''K m'' | Populat ion x Distanc e ''Km'' |
|------------|--------------------|----------------|----------------------------------|-------------------------------------|---|
| 1 | Arvi | 6277 | 0 | 0.5 | 3138.5 |
| 2 | Ajnale | 871 | 3 | 10 | 13936 |
| 3 | Awadha n | 4039 | 0 | 10 | 40390 |
| 4 | Bendrep ada | 1521 | 1 | 5 | 10647 |
| 5 | Chaugao n | 3919 | 3 | 5 | 43109 |
| 6 | Dhadre | 2197 | 0 | 5 | 10985 |
| 7 | Dhadri | 1073 | 0 | 5.5 | 5901.5 |
| 8 | Hendrun | 3428 | 2 | 5 | 30852 |
| 9 | Kulthe | 1159 | 2 | 5 | 10431 |
| 10 | Moghan | 3813 | 1 | 5 | 26691 |
| 11 | Purmepa da | 2379 | 4 | 3 | 26169 |
| 12 | Ranmala | 1987 | 7 | 7 | 41727 |
| 13 | Sadgaon | 3412 | 3 | 12 | 61416 |
| 14 | Tikhi | 2136 | 5 | 9 | 40584 |
| | SUM | 38211 | | | 365977. 00 |
| , | 9.58 | | | | |

Similarly the weighted mean distance is calculated for every PHC. The calculations are shown in Table 3. Table – 3 : Weighted Mean Distance – All PHCs

| Table – 3 : Weighted Mean Distance – All PHCs | | | | |
|---|-----|---------------------------|-------------------------|--------------------------------------|
| Sr. No. | РНС | Numbe r of Villages | Total Populati on | Weighted Mean Distance (Km) |

| 1 | ARVI | 14 | 38211 | 9.58 |
|----|-----------------|-----|--------|-------|
| 2 | BORI S | 11 | 32301 | 10.39 |
| 3 | BOR KUN D | 13 | 26706 | 8.99 |
| 4 | KHE DA | 12 | 34229 | 10.31 |
| 5 | KUS UMB E | 13 | 27300 | 10.34 |
| 6 | LAM KANI | 13 | 26009 | 12.51 |
| 7 | MUK ATI | 22 | 63122 | 16.83 |
| 8 | NAG AON | 11 | 29950 | 7.79 |
| 9 | NER | 11 | 28007 | 15.27 |
| 10 | SHIR UD | 12 | 30821 | 11.85 |
| | SUM | 132 | 336656 | |

IV. RESULTS

It is evident from the Table 3, that all the 10 primary health centers of Dhule taluka are serving a total population of 3,36,656 souls (as per 2011 census), which is living in 132 villages which includes the Wadi and Tanda. The weighted mean distance is minimum (7.79 Kms) for PHC - 8 i.e. Nagaon and maximum (16.83 Kms) for PHC -7 i.e. Mukati. The population under the PHC-7 is highest i.e. 63122, which is around 18% of the total population under all PHCs. This may be one of the reasons behind it. The weighted mean distance of PHC-9 is also quite high i.e. 15.27, whereas its population coverage (28007) is less than that of PHC - 7 (29950). It is evident from the figure 4.14 that for eight PHCs the weighted mean distance varies from 7.79 - 12.51, whereas for two PHCs i.e. PHC-9 (Ner) and PHC-7(Mukati), it is more than 15 Kms. Hence, the relocation of the villages under the near by PHC with better/shorter transport routes should be done. This may be suggestion for PHC-9 (Ner), PHC-6 (Lamkani) and PHC-10 (Shirud). However for PHC-7 (Mukati), the only feasible solution is the division of jurisdiction in two PHCs or



An ISO 3297: 2007 Certified Organization

Volume 3, Special Issue 4, March 2014

National Conference on Recent Advances in Civil Engineering (NCRACE-2013)

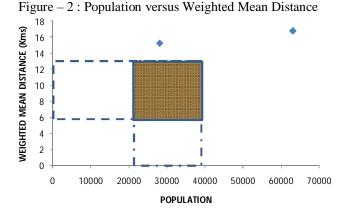
During 15-16 November, 2013

Organized by

Department of Civil Engineering, North Eastern Regional Institute of Science and Technology, Nirjuli, Itanagar, Arunachal Pradesh, India.

introduction of new PHC. The plot of population versus weighted mean distance is shown in Figure - 2.

It is clear from the plot that there is no correlation between the population coverage and weighted mean distance.

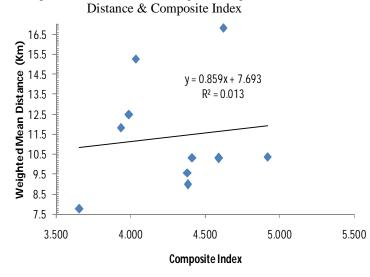


The composite indices of the all ten primary health centers are calculated and is shown in Figure -3, which is the weighted average of the rated value of eight dimensions i.e. area, facilities, water supply, sanitation, campus environment, man-power, building condition (PHC) and building condition of quarter, i.e. area, facilities, water supply, sanitation, campus environment, man-power, building condition (PHC) and building condition (PHC) and building condition (PHC) and building condition of quarter, on which the functional audit is done **[viii]**.

Figure – 3 : Composite Index of All Primary Health Centers [viii] 6.000 Weighted Rated Value i.e. Composite Index 4.624 4.594 4.413 4.384 5.000 3.991 3.657 3.935 036 4.000 3.000 2.000 1.000 0.000 PHC-5 PHC-9 PHC-10 PHC-2 PHC-3 PHC-6 PHC-8 PHC-4 PHC-7 PHC-1

The weighted mean distance versus the composite index plot as shown in Figure - 4 does not show any correlation.

Figure – 4 : Correlation among the Weighted Mean



V. CONCLUSIONS

- i. The relocation of the villages in the jurisdiction of PHC-9 (Ner), PHC-6 (Lamkani) and PHC-10 (Shirud) is suggested for reducing the travelling distances. Some of the villages at farthest points may be relocated to the nearest center.
- ii. The PHC-7 (Mukati), which have 22 villages and 63122 souls in its jurisdiction needs immediate attention of authorities for introducing another PHC by dividing its jurisdiction.
- iii. It is clear from the analysis that there is no correlation between the population coverage and weighted mean distance.
- iv. The weighted mean distance versus the composite index plot does not show any correlation.

REFERENCES

 Bamidele James O., Olugbenga-Bello, Adenike I., Parakoyi B. Dauda, (2010), "Preferred Choice of Health Facilities for Healthcare Among Adult Residents In Ilorin Metropolis, Kwara State, Nigeria", International Journal of Health

Copyright to IJIRSET



An ISO 3297: 2007 Certified Organization

Volume 3, Special Issue 4, March 2014

National Conference on Recent Advances in Civil Engineering (NCRACE-2013)

During 15-16 November, 2013

Organized by

Department of Civil Engineering, North Eastern Regional Institute of Science and Technology, Nirjuli, Itanagar, Arunachal Pradesh, India.

Research, 3(2): 79-86.

- [ii] Census of India, District Census Hand Book, (2011), Dhule Series 16, Part 12-A and B.
- [iii] Dalal Ajit K., (2005), "Integrating Traditional Services Within Primary Health Care", Journal of Health Management, 7(2): 249-262.
- [iv] Doherty J., Rispe L., and Webb N., (2003), "Developing A Plan For Primary Health Care Facilities In Soweto, South Africa. Part II: Applying Locational Criteria", Health Policy and Planning; 11(4): 394-405.
- [v] Garg S., Singh R. and Grover M., (2012) "India's Health Workforce: Current Status And The Way Forward", The National Medical Journal of India,
- [vi] Indian Public Health Standards (IPHS) 2012, for Infrastructural Facility Guidelines.
- [vii] Majumder Amlan V., and Upadhyay, (2004), "An Analysis of The Primary Health Care System In India with Focus on Reproductive Health Care Services", Artha Beekshan, 12(4): 29-38.
- [viii] Patil Rajendra D. and Dwivedi Arun Kumar (2013), "Framework for Functional Audit of Primary Health Centers Using Analytical Hierarchy Process", International Journal of Mathematical Science & Engineering Applications (IJMESA), 7(VI): 1-10.
- [ix] Sambit and Roy Tuttl, (2013), "A Micro Level Analysis of Disparities in Health Care Infrastructure in Birbhum District, West Bengal, India", IOSR Journal of Humanities and Social Science (IOSR-JHSS), 7(3): 25 - 31.
- [x] Roy Somnath, (2009), "Primary Health Care In India", Health and Population - Perspectives & Issues 8(3): 135-167.