

(An ISO 3297: 2007 Certified Organization) Vol. 5, Issue 3, March 2016

Investigation of Foraminifera from Gourpi Formation, North of Iiam, Iran and Their Paleonecological Significance

Nooshin Habibi Babadi¹*, M.Shankara², Behzad Gholami³

Ph.D Student, Department of Studies in Earth Science, Manasagangotri, University of Mysore, Mysore, India^{1,3}

Professor, Department of Studies in Earth Science, Manasagangotri, University of Mysore, India

Mysore, India.²

ABSTRACT: The current study is on Gourpi formation located in north-west of Ilam. This section with about 120 meters of thickness consists of Marl with Mid-layers of Calcareous Marl which also includes stones of clayey Calcareous parts of Emam Hassan based on geology. The lower boundary of this section is covered and is discontinuously situated over the Ilams formation whereas the upper boundary is well visibly continuously situated below the Pabdeh's formation. Through the boundary of cretaceous-Paleocene there exists a lag of sedimentation and reduction is depth due to absence of AbathomphalusMayarousis Species. As per as the studies done on 43 samples taken from the above section, 24 substances and 54 species where identified. As per as the increase in Planktonic foraminifers Index, the age of Gourpi formation in this section have been estimated to be between mid-campanian and late Paleocene. The analysis of the identified Foraminifers with respect to the Environmental zoning [5][6], leaded to identification of the following nine environmental zones: Globotruncanaventricosa Interval zone, Radotruncanacalcarata Taxon-Range zone, Globotruncanellahavanensis Partial-Range zone, Globotruncanaaegyptiaca Interval zone, Praemuricauncinata Interval zone and Morozovellaangulata Interval zone.

KEYWORDS: Gourpi Formation, Ilam, Imam Hassan, planktonic foraminifera, bio zone.

I. INTRODUCTION

The Gourpi Formation, situated in the folded section of Zagros Zone is of quite important from a research perspective as it contains a Cretaceous-Paleocene boundary (K/Pg) and high potentiality in creating Source rocks. Its patterned partition situated in northern oilfield section of Lali and northern-east section of MasjedSoleiman has a thickness of 320 meters and consists of limestone clays and bluish gray shale. There are a number of national and international researches done on these foraminifers [1, 2, 3, and 4]. The studied section in the northwest of Ilam is located in the northern part of Emamzadeh-Bakhtiyar link road. (**figure1**)

As per as the necessary studies and a Cross-country analysis, about 43 samples were taken from Gourpi formation and the lower section of Pabdeh formation. After preparing thin sections, each and every sample was examined based on their fossil content. Their stratigraphic distribution of microfossils and environmental zoning (Bio zone) were achieved as well.



(An ISO 3297: 2007 Certified Organization)

Vol. 5, Issue 3, March 2016

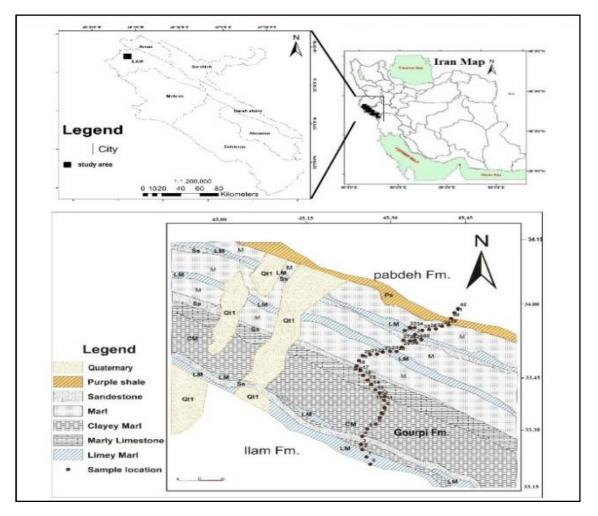


Figure 1: The root to the section under study

II. STRATIGRAPHY

The Gourpi formation has a thickness of about 120 meters. The lower boundary of this section is covered and is discontinuously situated over the Ilams formation whereas the upper boundary is well visibly continuously situated below the Pabdeh's formation. In terms of geology, the cut is divided into four units. The first unit consists of brown and dark shale with mid-layers of limestone and clay containing pyrite particles. The second unit consists of low weathering cream colored limestone clays with mid-layers of colloidal parts and particles of pyrite which assumed to be equivalent with the Imam Hassan section limestone. The third unit contains marl with mid-layers of bluish gray limestone marl. The fourth distinguishable unit consists of Chocolate colored marl with weathered layers of greenish marl and reddish brown marl. It is noteworthy to know that Cretaceous-Paleocene (k / pg) boundary is in 116 meters of thickness from their base. By this boundary a geological change from dark bluish grey marl to soft marls of reddish brown can be observed which implies and end to Cretaceous and its change to Paleocene.



(An ISO 3297: 2007 Certified Organization)

Vol. 5, Issue 3, March 2016

III. ENVIRONMENTAL STRATIGRAPHY

Once the type and species of Planktonic foraminifera have been identified, to determine the environmental zones of Upper Cretaceous and Lower Paleocene, [5] and [6] are used respectively. As per as this study a total of 24 types and 54 species were identified (Figure 2). Environmental zones in our section of interest are as follows:

1. Globotruncanaventricosa Interval zone:

The range of this environmental zone lies within the first appearance of Globotruncanaventricosa and the first appearance of Radotruncanacalcarata. It ages to Mid-Campanian and some the foraminifera in this zone are as follows: Contusotruncana fornicate, Globotruncanaarca, Globotruncanabulloides, Globotruncanalinneiana, Globotruncanamariei, Globotruncanitaelevata, Pseudotextularianuttalli, Rugoglobigerinarugosa.

2. Radotruncanacalcarata Taxon- Range zone of[7]:

This zone consists of the aforementioned taxon and it ages to Late Campanian. Some of the foraminifera in this zone are: Archaeoglobigerinacretacea, Contusotruncana fornicate, contusotruncanapatelliformis, Globotruncanaarca, Globotruncanabulloides, Globotruncanalinneiana, Globotruncanamariei, Globotruncanaventricosa, Globotruncanitaelevata, Globotruncanitastuarti.

3. Globotruncanellahavanensis Partial – Range zone:

The range of this environmental zone lies with the last presence of Radotruncanacalcarata and the rise in Globotruncanaaegyptiaca. This zone is equivalent to G.stuartiformis environmental zone introduced by [8]. It ages to Late Campanian and some the foraminifera in this zone are as follows: Archaeoglobigerinacretacea, Contusotruncana fornicate, contusotruncanapatelliformis, Globotruncanaarca, Globotruncanabulloides, Globotruncanalinneiana, Globotruncanamariei, Globotruncanaventricosa, Globotruncanitaelevata, Globotruncanitastuarti.

4. Globotruncanaaegyptiaca Interval- zone of [5]:

The range of this environmental zone lies within the first appearance of G.aegyptiacaand the first appearance of Gansserinagansseri. It ages to late Campanian. Some of the foraminifera along this environmental zone are: Archaeoglobigerinacretacea, Contusotruncana fornicate, Contusotruncanapatelliformis, Contusotruncanaplummerae, Globotruncanaarca, Globotruncanabulloides, Globotruncana.

5. Gansserinagansseri Interval zone of [9]:

The range of this environmental zone lies within the first appearance of G.gansseri and the first appearance of Contusotruncanacontusa. It ages to Former Maastrichtian and contains the following foraminifera: Archaeoglobigrinacretacea, Contusotruncana fornicate, Contusotruncanapatelliformis, Contusotruncanapalicta, Contusotruncanaplummerae, Globotruncanaaegyptiaca.

6. Contusotruncanacontusa Interval zone of[9]:

As per as Premoli Silva &Bolli the range of this environmental zone lies within the first appearance of C.contusa until the first appearance of A.mayaroensis, however the current study shows that the A.mayaroensis does not exist and hence the range of this environmental zone is assumed to be within the first appearance of C.contusa until the first appearance of Species similar to A.mayaroensis species. It ages to Former Maastrichtian. Some of the foraminifera in this zone are: Contusotruncana fornicate, Contusotruncanapatelliformis, Contusotruncanaplummerae, Gansserinagansseri, Globotruncanaarca, Globotruncanadupeubeli, Globotruncanamariei, Globotruncanaventricosa, Globotruncanastuarti.

7. Pseudoguembelinahariaensis Interval zone of[10]:

The range of this environmental zone lies within the first begins of Pseudoguemblinahariaensis until the end presence of Gansserinagansseri. In the late Maastrichtian sedimentary poverty and the biological chaos phenomena caused by it in the border k/Pg end of this ecological zone is yet not well understood. It ages to late Maastrichtian and some foraminifera that live along this zone include: Contusotruncanacontusa, Gansserinagansseri, Globotruncanaaegyptiaca, Globotruncanaarca, Globotruncanamariei, Globotruncanellahavanensis, Globotruncanitastuartiformis.



(An ISO 3297: 2007 Certified Organization)

Vol. 5, Issue 3, March 2016

8. Praemuricauncinata Interval zone of[11]:

Within this ecological zones range between premiere Praemuricauncinata to premiere Morozovellaangulate.It ages to danian and some the foraminifera in this zone are as follows: Chiloguembelinamidwayensis, Chiloguembelinasubtriangularis, Praemuricainconstans, Subbotinatriangularis, Subbotinatriloculinoides.

9. Morozovellaangulata Interval zone:

The range of this environmental zone lies within the first appearance of Morozovella angulate and the first appearance of Globanomalinapseudomenardii. It ages to selandian stage and contains the following foraminifera: Chiloguembelinamidwayensis, Chiloguembelinasubtriangularis, Praemuricainconstans, Praemuricauncinata, Subbotinatriangularis, Subbotinatriloculinoides.

IV. CONCLUSION

This study on Gourpi formation of the section of interest resulted in identification of 9 Environmental Zones, 24 types and 54 species. The age of Gourpi formation in this section are estimated to be between Mid-Campanian to Late Paleocene. The lower boundary of this section is covered and is discontinuously situated over the Ilams formation whereas the upper boundary is well visibly continuously situated below the Pabdeh's formation. This section with about 120 meters of thickness consists of Marl with Mid-layers of Calcareous Marl which also includes stones of clayey Calcareous parts of Emam Hassan based on geology. Over the Cretaceous-Paleocene border the Sedimentary poverty phenomenon is observed where the absence of A.mayaroensis species signs point to reduction in depth and sedimentary poverty.

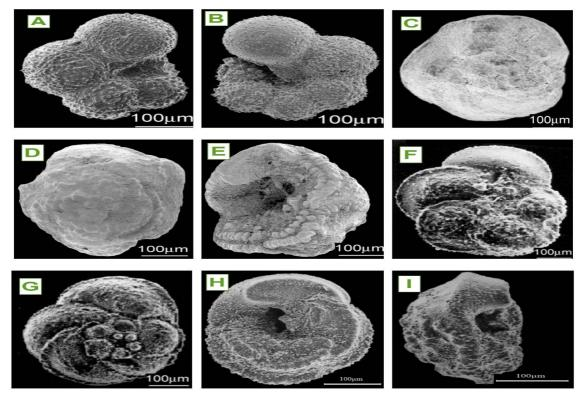


Plate 1. A- ArchaeoglobigerinaCretacea; B- ArchaeoglobigerinaCretacea; c- ContusotruncanaContusa; D- ContusotruncanaContusa; E-ContusotruncanaContusa; F- Contusotruncana Fornicate; G- ContusotruncanaFornicata; H- ContusotruncanaFornicata; I-ContusotruncanaFornicata.

Plate 2.A-Contusotruncana Fornicate; B-ContusotruncanaPatelliformis; C-ContusotruncanaPatelliformis; E-ContusotruncanaPatelliformis; F-ContusotruncanaPatelliformis; F-ContusotruncanaPatelliformis; G-ContusotruncanaPatelliformis; G-ContusotruncanaPatelliformis; B-ContusotruncanaPatelliformis; F-ContusotruncanaPatelliformis; G-ContusotruncanaPatelliformis; G-ContusotruncanaPatellif



(An ISO 3297: 2007 Certified Organization)

Vol. 5, Issue 3, March 2016

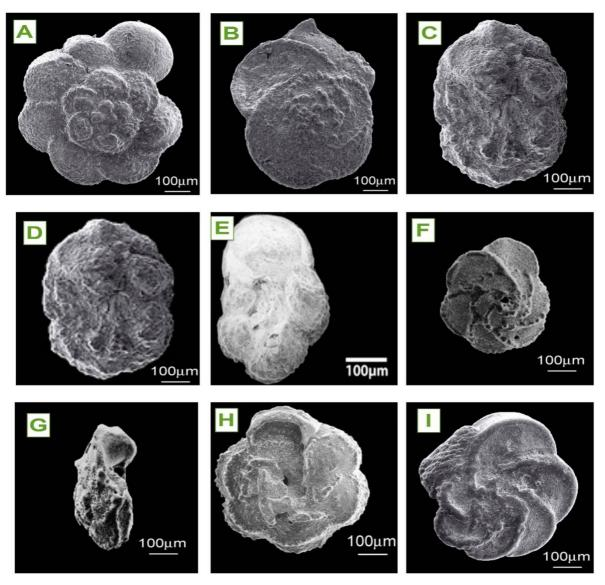


Plate 3.A- GlobotruncanaBulloides; B- GlobotruncanaaegyptiacaNakkady; C- GlobotruncanaaegyptiacaNakkady; D-GlobotruncanaaegyptiacaNakkady; E- Globotruncanaaegyptica; F- Globotruncanaarca; G- Globotruncanaarca; H-Globotruncanaarca; I-GlobotruncanaLinneiana



(An ISO 3297: 2007 Certified Organization)

Vol. 5, Issue 3, March 2016

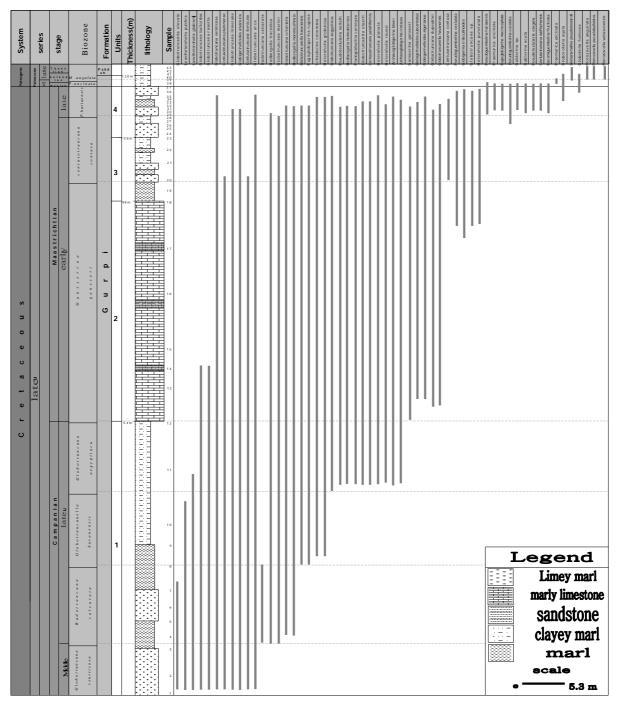


Figure 2: Gourpi planktonic foraminifera range extends in the studied section.



(An ISO 3297: 2007 Certified Organization)

Vol. 5, Issue 3, March 2016

		TS	SCr	eat	or	Biozon										
St Chrono		lard atigr	aphy			Berggren et al., 1995				Berggren and Pearsone, 2005					This study	
		n e	Danian Selandian Thanetian	P5	2	M.velascoensis Ac.soldadoensis-Gl. pseudomenardii				P5					M.subbotinae	
				P4c						P4c						
				P4b		Ac.soldadoensis-Ac. subsphaerica Gl. pseudomenardii-Ac. subsphaerica I. albeari-Gl. pseudomenardii M. angulata-I. albeari						the second second second second				
				P4a	(P4b P4a		Ac. subsphaerica Gl. pseudomenardii-P. variolaria			Gl. pseudomenardii	
				P3b						P3b		• · · · · ·	l. albeari			
	a			P3a						P3a				M. angulata		
	200	c e		P2		M. angulata-P. uncinata				P2			P. uncinata		P. uncinata	
4	•	l e o		Plc	3	M. angulata-P. uncinata				P1c	M. angulata-P. uncinata					
				P1b P1a		S. triloculinoides-Gl. compressa				P1b	S. triloculinoides					
	2	P a				P. eugubina-S. triloculinoides				Pla	P. psedobulloides					
		Calif		Pa		P. eugubina				Pa		P. eugubina				
				P0	N.	G. creta			_	PO			G. cretacea			
				10		O. creta	Robasz	malai e		10			G. cretacea	Permoli silva &	<hr/>	
				C	aron, 1985	Nederbraght, 1991		Heterohe	Hardenb 19	ool et a 998	al.,	Li & Keller, 1998 and Li et al., 1999	Petrizzo, 2003	Sliter, 1995 and Permoli silva &	This study	
	+		Campanian Maasterichtian				athomphalus mayaroensis	Pseudogue. hariaensis			-	Pse. hantken. (CF1)		Verga, 2004		
												Pse. palpebra. (CF2)			\geq	
				Ab	athomphalus							1. ()				
				mayaroensis		Racemiguembelina fructicosa	Abathomphalus mayaroensis	Racemiguembelina fructicosa	Abatho maya Lucticosa			Pse. hariaensis. (CF3) Racemiguembelina fructicosa (CF4)	Abathomphalus mayaroensis	Abathomphalus mayaroensis	Pseudoguembelina hariaensis	
				Gansserina gansseri		Gansserina	Gansserina gansseri	Racem fauoglobulina cervulinoides Ga		guembelina cticosa		Pseudotextularia intermedia (CF5) Contusotruncana contusa (CF6)	Gansserina gansseri	Contusotruncana contusa and Racemiguembelina fructicosa	Contusotruncana contusa	
	s n					gansseri			Gansserina gansseri		_	Gansserina gansseri (CF7)	Gan ga	Gansserina gansseri	Gansserina gansseri	
	tace0	Late		Globotruncana aegyptiaca Globotruncanella havaensis		Globotruncanella	Globotruncana acgyptiaca	Pseudogu. excolata	Globoti aegyr		a	Rugoglobigerina hexacamrata (CF8b) Globotruncana aegyptiaca (CF8)	Globotruncana aegyptiaca	Globotruncana aegyptiaca	Globotruncana aegyptiaca	
	C r e					havaensis	Globotruncanella havaensis	Pseudotxtularia elegans	Globotru hava		lla	Globigerinelloides subcarinatus (CF9)	Globotruncanella havaensis	Globotruncanella havaensis	Globotruncanella havaensis	
					dotruncana calcarata	Radotruncana calcarata	Radotruncana calcarata	Pseudoguembelina costulata	Radotruncana calcarata Globotruncana ventricosa		ı	Radotruncana calcarata (CF10)	Radotruncana calcarata	Radotruncana calcarata	Radotruncana calcarata	
				Globotrunca ventricosa		Globotruncana ventricosa	Globotruncana ventricosa				a	Globotruncana ventricosa	Globotruncana ventricosa	Globotruncana ventricosa	Globotruncana ventricosa	

Figure 3: A Comparison of planktonic foraminifers' environmental zones in the current study with environmental standards and ecological zones of Tethys basin during the Upper Cretaceous [5] and Paleocene [6].

REFERENCES

A.ZAREI, 2005, Palynological, Biostratigraphy and paleoecology of Gourpi cutting pattern, master's thesis, Tehran University, Page-151.
M.R.Taheri, 1998, LithostratigraphyGourpi in regions of Lorestan and Abadan and Dezful embayment, Master Thesis, Faculty of Science, University of TarbiyatMoalem, page-171.



(An ISO 3297: 2007 Certified Organization)

Vol. 5, Issue 3, March 2016

- [3] M.Nowrouzi, 2001, MICROBIOSTRATIGRAPHY Gourpi study of the anticline Sultan (central region of Lorestan) to Gourpi anticline (section Gourpi, North East province), Master Thesis, Tehran University, Page-152.
- [4] James, G, A, and Wynd, J,G, (1965)., Stratigraphic nomenclature of the Iranian oil consortium agreement, America Association of Petroleum Geologists Bulletin 49:2182-2245.
- [5] Caron, M., (1985). Cretaceous planktonic foraminifera; In: Bolli, H.M., Saunders, J.B., and Perch-Nielsen, K. (Editors). Plankton Stratigraphy; Cambridge University Press, Cambridge, 11-86.
- [6] Berggren W.A., and Pearson P.N, (2005), A revised tropical to subtropical Paleocene planktonic foraminiferal zonation; The Journal of Forminiferal Research 35: 279-298.
- [7] Herm, D, (1962), Stratigraphische and MicropalaontologischeUntersuchungen der OberkreideimLattengebirge and imNierental, Abh, bayer, Akad, Wiss, Munchen, new ser., 104.
- [8] Caron, M., and Odin, G. S., (2001). Report on a preliminary study of the planktonic foraminifera of the Campanian-Maastrichtian succession at Tercis (Landes, France). In: Odin, G.S., (Editor) The Campanian-Maastrichtian stage boundary: Characterisation at Tercis les Bains (France): correlation with Europe and other continents: IUGS Special Publication (monograph) Series 36; Developments in Paleontology and Stratigraphy Series 19, Elsevier Sciences Publ. Amsterdam, Chapter C5a, 334-337.
- [9] Premoli Silva, I, Bolli H, M, (1973). Late Cretaceous to Eocene planktonic foraminifera and Stratigraphy of the leg15 sites in the Caribbean sea. In Edgar N T, saunders J B et al, Initial Reports of the Deep Sea Drilling Project, V 15, pp. 499- 547, (U, S, Government Printing Office), Washington D, C.
- [10] Li, L. and Keller, G. (1998a). Maastrichtian climate, productivity and faunal turnovers in planktonic foraminifera in South Atlantic DSDP Sites 525 and 21. Marine Micropaleontology 33, 55-86.
- [11] Bolli, H.M., (1957)., Planktonic foraminifera from the Eocene Navet Formation and San Ferando Formations in Trinidad, B.W.I., in LoeblichA.R.Jr., and collaborators (Editors). Studies in Foraminifera: Bulletin of the United States National Museum 215: 155-172.