

e-ISSN: 2319-8753 | p-ISSN: 2320-6710

EDIA

International Journal of Innovative Research in SCIENCE | ENGINEERING | TECHNOLOGY

# INTERNATIONAL JOURNAL OF INNOVATIVE RESEARCH

808

IN SCIENCE | ENGINEERING | TECHNOLOGY

Volume 10, Issue 5, May 2021

INTERNATIONAL STANDARD SERIAL NUMBER INDIA

### Impact Factor: 7.512

9940 572 462

6381 907 438

 $\odot$ 

🖂 ijirset@gmail.com





| e-ISSN: 2319-8753, p-ISSN: 2320-6710| <u>www.ijirset.com</u> | Impact Factor: 7.512|

||Volume 10, Issue 5, May 2021||

DOI:10.15680/IJIRSET.2021.1005242

## Lane Detection for Self Driving Cars Using Python

Prof V. N. Kukre<sup>1</sup>, Ms. H. A. Shinde<sup>2</sup>, Shreya Wadkar<sup>3</sup>, Samruddhi Takawale<sup>4</sup>, Ambika Moze<sup>5</sup>, Neeraj Borude<sup>6</sup>

HOD, Dept. of Computer Engineering, AISSMS Polytechnic, Pune, Maharashtra, India<sup>1</sup>

Project Guide, Dept. of Computer Engineering, AISSMS Polytechnic, Pune, Maharashtra, India<sup>2</sup>

Diploma Student, Dept. of Computer Engineering, AISSMS Polytechnic, Pune, Maharashtra, India<sup>3</sup>

Diploma Student, Dept. of Computer Engineering, AISSMS Polytechnic, Pune, Maharashtra, India<sup>4</sup>

Diploma Student, Dept. of Computer Engineering, AISSMS Polytechnic, Pune, Maharashtra, India<sup>5</sup>

Diploma Student, Dept. of Computer Engineering, AISSMS Polytechnic, Pune, Maharashtra, India<sup>6</sup>

**ABSTRACT**: AI software in the car is connected to all the sensors and collects input from Google Street View and video cameras inside the car. The AI simulates human perceptual and decision-making processes using deep learning and controls actions in driver control systems, such as steering and brakes. In this self driving car the car detects the lanes on the road with the given instructions without any human control.

A self-driving car is almost entirely autonomous. It still requires a human driver to be present but only to override the system when necessary. It is not self-driving in the purest sense, but it can drive itself in ideal conditions. It has a high level of autonomy. Many of the cars available to consumers today have a lower level of autonomy but still have some self-driving features.

KEYWORDS: Self Driving, Artificial Intelligence, Finding Lanes, Gaussian Blur.

#### **I.INTRODUCTION**

We got the idea of this project when we were doing some work on Computer. We were watching a video on you tube where a man was showing how he actually designed a self - driving car which could detect lanes. So we suggested this topic to our guide and that's how this topic was finalized.So, in this way we got the idea of this project and later we discussed this idea with our Teachers and they also gave us the permission to do further activities according to this Idea

#### **II.LITERATURE SURVEY**

The problem of road or lane perception is a crucial enabler for advanced driver assistance systems. As such, it has been an active field of research for the past two decades with considerable progress made in the past few years. The problem was confronted under various scenarios, with different task definitions, leading to usage of diverse sensing modalities and approaches. In this paper we survey the approaches and the algorithmic techniques devised for the variousmodalities over the last 5 years. We present a generic break down of the problem into its functional building blocks and elaborate the wide range of proposed methods within this scheme. For each functional block, we describe the possible implementations suggested and analyse their underlying assumptions. While impressive advancements were demonstrated at limited scenarios, inspection into the needs of next generation systems reveals significant gaps. We identify these gaps and suggest research directions that may bridge them



| e-ISSN: 2319-8753, p-ISSN: 2320-6710| <u>www.ijirset.com</u> | Impact Factor: 7.512|

#### ||Volume 10, Issue 5, May 2021||

DOI:10.15680/IJIRSET.2021.1005242

#### **III.DISCUSSION**

The amount of data produced was large however the research was limited by a relatively small sample size. It is important to capture a wide range of differences in behaviors and that would be useful. ORD is a subjective measure of drowsiness that would state opinion about observable fact or event. There was a limited rating of ORD with use of single organism however going further improvements in drowsiness detection systems may be expected due to several factors, including improved applications, the addition of unnoticed features from heart beats and devices used for tracking the information, and the environmental conditions such as day and circumstances. A certain crowd drove at the same time wherein the time utilized for rest / sleep was same, removing time of as useful variable for training. The low sampling rate of device could not provide the accuracy of some dependent measures

#### **IV.PROPOSED ALGORITHM**

Step I: Installing Anaconda Distribution. Download Anaconda from anaconda.com and download the latest python version in your Windows/Mac/Linux. Once download is complete start the installation process in your respected OS. Installing Text Editor Atom. Download Atom from Atom.io and download the latest Atom version in your Windows/Mac/Linux. Once download is complete start the installation process in your respected OS.

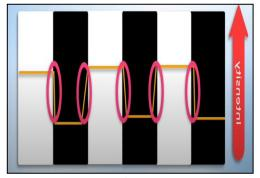
Step II: Creating a Folder and File. Create a folder (Finding-Lanes) and then a file(Lanes.py) inside it. Now download and install the image you need for your code.



(Fig 1.0)

Step III: Gray scale Conversion

Identifying sharp changes in intensity in adjacent pixels Converting original image to gray scale has its benefit. We have to find yellow and white lanes, and converting original image to gray scale increases the contrast of lanes with respect to road.



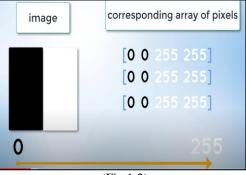
(Fig 1.1)



| e-ISSN: 2319-8753, p-ISSN: 2320-6710| <u>www.ijirset.com</u> | Impact Factor: 7.512|

||Volume 10, Issue 5, May 2021||

#### DOI:10.15680/IJIRSET.2021.1005242



(Fig 1.2)

Now we convert our image to gray scale



(Fig 1.3, 1 channel)



(Fig 1.4, 3 Channel)



| e-ISSN: 2319-8753, p-ISSN: 2320-6710| <u>www.ijirset.com</u> | Impact Factor: 7.512|

||Volume 10, Issue 5, May 2021||

DOI:10.15680/IJIRSET.2021.1005242


Step IV: Gaussian Blur. Reduce image noise.







Step V: Canny. Measure adjacent change in intensity in all directions x and y. Used to trace the strongest outline in the image .



(Fig 1.7)

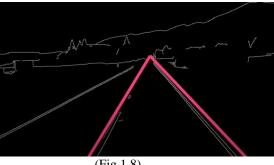


| e-ISSN: 2319-8753, p-ISSN: 2320-6710| <u>www.ijirset.com</u> | Impact Factor: 7.512|

||Volume 10, Issue 5, May 2021||

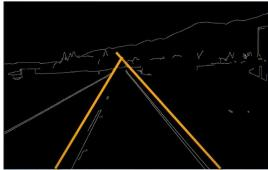
DOI:10.15680/IJIRSET.2021.1005242

Now we specify this region as the area of interest.




(Fig 1.8)

Step VI: Bit wise\_ and :



(Fig 1.9)



(Fig 1.10)

Т



| e-ISSN: 2319-8753, p-ISSN: 2320-6710| <u>www.ijirset.com</u> | Impact Factor: 7.512|

||Volume 10, Issue 5, May 2021||

DOI:10.15680/IJIRSET.2021.1005242

Detect the blue lines on our image.



(Fig 1.11)

After this we merge these lines with the color image.



(Fig 1.12)

Step VII: Download and the video in the code.

V.RESULT



(Fig 1.13)

L



| e-ISSN: 2319-8753, p-ISSN: 2320-6710| <u>www.ijirset.com</u> | Impact Factor: 7.512|

#### ||Volume 10, Issue 5, May 2021||

DOI:10.15680/IJIRSET.2021.1005242

#### VI.CONCLUSION

In just the past few years, AI has gone from being nearly forgotten to becoming the largest Research and Development (R&D) investment of many organizations across the world. While setting up the genuine undertaking and report of the equivalent, we had a disarray and that how we'll begin the venture and what we'll do in the event that it doesn't work consummately, etc. Absence of inspiration was ascending in our gathering yet our venture manage guided us and encouraged us in finding the right sources which are needed to achieve our task. First we thought we'll complete our project using Java language but after studying Java a little bit deeper, we've got to know that Python is more easy and fast and more efficient language as compared to Java. At that point we turned towards Python and in the wake of picturing the code and the bundles that are available in Python language we got completely energized and roused to do further exercises to finish our venture.

#### REFERENCES

- [1] B Morris, A Doshi and M Trivedi, "Lane change intent prediction for driver assistance: On-road design and evaluation[C]" in Intelligent Vehicles Symposium, IEEE, pp. 895-901, 2011.
- <sup>[2]</sup> M B D Paula and C R Jung, "Real-Time Detection and Classification of Road Lane Markings[C]", *Xxvi Conference on Graphics Patterns and Images*, pp. 83-90, 2013.
- [3] G Kaur, D Kumar, G Kaur et al., "Lane Detection Techniques: A Review[J]", *International Journal of Computer Applications*, vol. 112, no. 10, pp. 4-8, 2015.
- [4] H Dorum, J D Lynch and M Gnedin, Creating geometry for advanced driver assistance systems: US, 2014.
- [5] V S Bottazzi, P V K Borges, B Stantic et al., "Adaptive Regions of Interest Based on HSV Histograms for Lane Marks Detection[M]" in Robot Intelligence Technology and Applications 2, Springer International Publishing, pp. 677-687, 2014.
- [6] M B D Paula and C R Jung, "Real-Time Detection and Classification of Road Lane Markings[C]", *Xxvi Conference on Graphics Patterns and Images*, pp. 83-90, 2013.
- [7] S C Tsai, B Y Huang, Y H Wang et al., "Novel boundary determination algorithm for lane detection[C]", *International Conference on Connected Vehicles and Expo*, pp. 598-603, 2014.
- [8] F Măriut, C Foşalău and D Petrisor, "Lane mark detection using Hough transform[C]", International Conference and Exposition on Electrical and Power Engineering, pp. 871-875, 2013.
- [9] S Srivastava, R Singal and M Lumba, "Efficient Lane Detection Algorithm using Different Filtering Techniques[J]", *International Journal of Computer Applications*, vol. 88, no. 3, pp. 6-11, 2014.
- <sup>[10]</sup> K Ghazali, R Xiao and J Ma, "Road Lane Detection Using H-Maxima and Improved Hough Transform[C]", *Fourth International Conference on Computational Intelligence Modelling and Simulation*, pp. 205-208, 2012.



Impact Factor: 7.512





## INTERNATIONAL JOURNAL OF INNOVATIVE RESEARCH

IN SCIENCE | ENGINEERING | TECHNOLOGY





www.ijirset.com