

Volume 11, Issue 5, May 2022



Impact Factor: 8.118

ijirset@gmail.com











|| Volume 11, Issue 5, May 2022||

DOI:10.15680/IJIRSET.2022.1105369

Study of Intelligent Transportation System

Abhishek Pramod Gulhane, Prof. Kapil Tiwari

M. Tech Transportation Engineering, Department of Civil Engineering, G H Raisoni College of Engineering,
Amravati, Maharashtra, India

Department of Civil Engineering, G H Raisoni College of Engineering, Amravati, Maharashtra, India

ABSTRACT: The Intelligent Transportation Systems(ITS) have develop and deployed in order to improve transportation safety and mobility, reduces environmental impact, promotes sustainable transportation development and enhances productivity. ITS provide transport solution by utilizing state of the art information and telecommunication technologies. ITS combines high technology and improvements in information systems, communication, sensors, controllers and advanced mathematical methods with the conventional world of transportation infrastructure. It is an integrated system of people, roads and vehicles, designed to significantly contributes to improve road safety, efficiency and comfort.

KEYWORDS: ITS Areas, Enabling Technologies

I. INTRODUCTION

Intelligent transportation systems are redefining the way we move on our roadways. ITS is the application of advanced information and communications technology to surface transportation in order to achieve enhanced safety and mobility while reducing the environmental impact of transportation. These new technologies are designed to ensure that are roadways become more efficient and safe. The introduction of Intelligent Transportation Systems in road vehicles is predicted to enhance traffic safety and mobility considerably. Hence, transport policymakers in most countries are increasingly become interested in possibility of extensive implementation of ITS devices in real traffic environment. The successful deployment of these systems on large scale mainly depends on potential of the consumers. On the other hand, at the current point in development of ITS technologies there has been remarkably little interest shown in segmentation of the market to capture the likely difference in demands and expectations of drivers in various groups of age, gender, country, and so on.

Today's transportation is increasingly facing with the negative impacts of road traffic such as safety hazards, congestion, pollution, as well as consumption of energy and space of the externalities imposed by road transport, un-safety has become a major concern in recent years. This is a particular importance as the motorization is rapidly expanding, and accordingly travelling on roads is becoming ever more dangerous.

From global outlook, it has been recognized that the introduction of ITS in road vehicles is likely to enhance traffic safety and efficiency considerably. Regan et, al. define ITS as a variety of electronic systems, incorporation a number of information processing, communication, control and sensing technologies, serve to address different aspects of transportation problems. ITS can be used, for example, to improve traffic safety and travel efficiency, decrease congestion, increase road capacity, reduce vehicle emission and conserve energy. Although the potential of ITS technologies in environment protection and economic productivity improvements is promising definitely the greatest benefit they confer is in the enhancement of the road users safety.

II. METHODOLOGY

A. Aim of ITS

An intelligent transportation systems (ITS) is an advanced application which aims to provide innovative services relating to different modes of transport and traffic management and enable user to be better informed and make safer, more co-ordinated and smarter use of transport network.

B. Objective of ITS

ITS aims to achieve traffic efficiency by minimizing traffic problems. It enriches users with prior information about traffic, local convenience real-time running information, seat availability etc. Which reduces travel time of commuters as well as their safety and comfort.

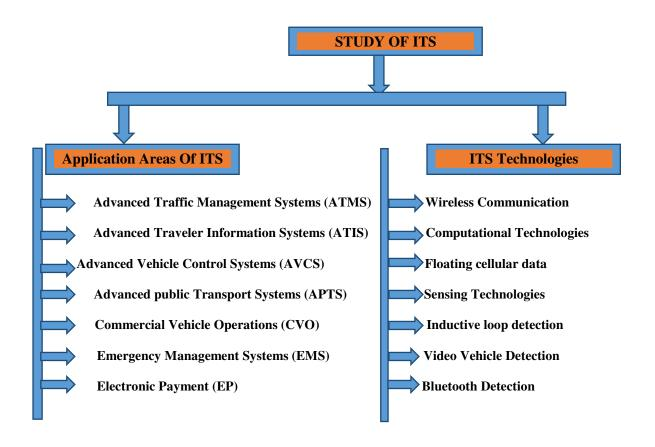
International Journal of Innovative Research in Science, Engineering and Technology (IJIRSET)



| e-ISSN: 2319-8753, p-ISSN: 2320-6710| www.ijirset.com | Impact Factor: 8.118|

|| Volume 11, Issue 5, May 2022||

| DOI:10.15680/IJIRSET.2022.1105369|



III. STUDIED SECTORS

A) Advanced Traffic Management Systems (ATMS)

Strategy	Description	Requirements
Incident Management	Early detection & response to	1) Incident detection / confirmation
	unscheduled events	2) Emergency response / motorist
		assistance
		3) Pre-trip and en-route advisory
Corridor Management	Balancing level of service among	1) Event and travel time monitoring
	alternate parallel routes within a	2) Pre-trip and en-route advisory
	corridor	
Network Management	Balancing level of service within	1) Event and travel time monitoring
	the network as a function of current	2) Pre-trip and en-route advisory
	conditions	
Travel Demand Management	Improving traffic flow by	1) Congestion Pricing
	managing travel demand	2) Ramp metering
Congestion Management	Mitigation the impact of recurring	1) Congestion monitoring
	and non- recurring congestion	2) Pre-trip and en-route advisory
		3) Lane & Ramp metering

B) Advanced Traveler Information System (ATIS)

1. Pre-trip information

Provide - Real Flow condition

- Alternate route
- -Scheduled Road Construction and Maintenance

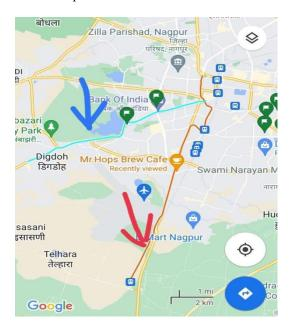


||Volume 11, Issue 5, May 2022||

| DOI:10.15680/IJIRSET.2022.1105369|

Helps to decide -Time of departure

- -Mode & Route to be used
- 2. Route guidance & navigation
- 3. On trip driver information
- 4. Parking information
- 5. Public Transport Information



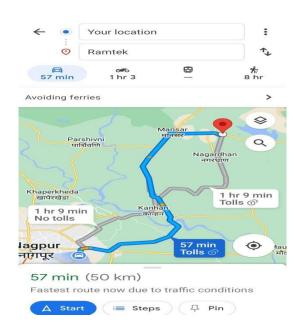


Fig 1: Pre- Trip information



Fig 2: parking Information

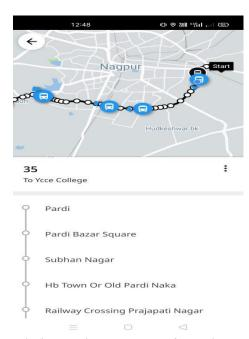


Fig 3:- Public Transport Information

C) Advanced Vehicle Control System (AVCS)

- 1. Vision Enhancement
- 2. Automated Vehicle Information



||Volume 11, Issue 5, May 2022||

| DOI:10.15680/IJIRSET.2022.1105369|

- Senses the environment & navigate without human input
- Uses Radar, Laser, GPS, Sensors, computer vision etc
- 3. Collision Avoidance
 - Uses radar, laser, camera & GPS.
 - Head-on collision warning
 - Lane departure Warning
 - Blind spot situation display
- 4. Pre-Crash Restraint Deployment

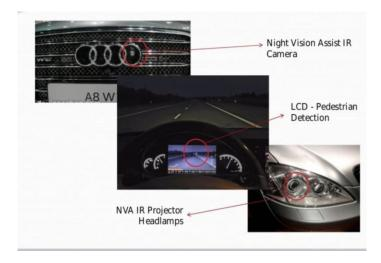
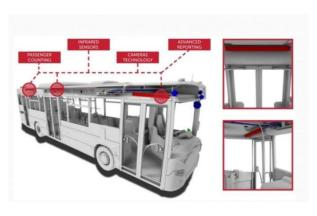


Fig 4:- Vision Enhancement System

D) Advanced Public Transport System (APTS)

- 1. Public Transport Management
 - Provide real time analysis of vehicles and facilities
 - GPS- based automatic vehicle Location (AVL)
 - Identifies deviation fromschedules
 - Assure transfer connection between vehicles and modes
- 2. Shared Transport Management



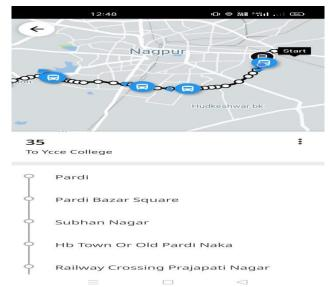


Fig 5:- Public Transport Management



||Volume 11, Issue 5, May 2022||

| DOI:10.15680/IJIRSET.2022.1105369|

E) Commercial Vehicle Operations (CVO)

- 1. Enhance Safety and efficiency of goods vehicle
- 2. Control or prevent theft of goods
- 3. Monitor movement of vehicle
- 4. Automatic Vehicle clearance at check-post/toll plazas

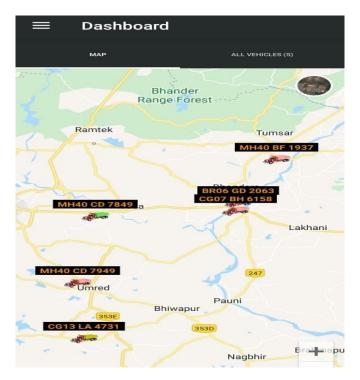


Fig 6:- Commercial Vehicle Operation

F) Emergency Management System (EMS)

- 1. Emergency Notification and Personal Security
- 2. Emergency Vehicle Management



Fig 7:- Emergency Vehicle Management

International Journal of Innovative Research in Science, Engineering and Technology (IJIRSET)



| e-ISSN: 2319-8753, p-ISSN: 2320-6710| www.ijirset.com | Impact Factor: 8.118|

||Volume 11, Issue 5, May 2022||

| DOI:10.15680/IJIRSET.2022.1105369|

G) Electronic Payment (EP)

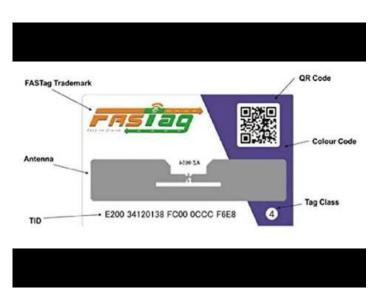






Fig 8:- Electronic payment

IV. CONCLUSION

ITS using in the world is considered as one of the most effective tools for solving transport problems and is a source of creating for new industries, the global goal of ITS design is the creation of a real-time monitoring and management systems for the transport system in order to improve the quality of transport services, reduce transportation costs, improve environmental safety.

Intelligent Transport Systems provide a set of strategies for addressing the challenges of assured safety and reducing congestion, while it accommodate the growth in transit ridership and freight movement. ITS improve transportation safety & mobility and enhance productivity through the use of advanced communications, sensors and information processing technologies. When integrated into the transportation systems infrastructure, and into vehicles themselves, these technologies relieve congestion, improve safety and enhance Indian productivity.

REFERENCES

- 1. Shandiz HT, Khosravi M, Doaee M. Intelligent Transport System Based on Genetic Algorithm. World Applied Sciences Journal. 2009: 6(7):908-913.
- 2. Anastasi G, Antonelli M, Bechini A, Brienza S, D'Andrea E, De Guglielmo D, Ducange P, Lazzerini Conference on Sustainable Internet and ICT for Sustainability (SustainIT), 2013 Oct, 1-4.
- 3. Wang FY. Parallel control and management for intelligent transportation systems: Concepts, architectures, and applications. IEEE Transactions on Intelligent Transportation Systems. 2010 Sep; 11(3):630-638.
- 4. Miller P, Liu W, Fowler C, Zhou H, Shen J, Ma J, Zhang J, Yan W, McLaughlin K, Sezer S. Intelligent Sensor Information System For Public Transport—To Safely. Proceedings of 7th IEEE International Conference on Advanced Video and Signal Based Surveillance (AVSS), 2010 Aug, 533-538.
- 5. Alazawi Z, Altowaijri S, Mehmood R, Abdljabar MB. Intelligent disaster management systembased on cloud-enabled vehicular networks. Proceedings of 11th International Conference on ITS Telecommunications (ITST), IEEE, 2011, 361-368.













INTERNATIONAL JOURNAL OF INNOVATIVE RESEARCH

IN SCIENCE | ENGINEERING | TECHNOLOGY







📵 9940 572 462 🔯 6381 907 438 🔀 ijirset@gmail.com

