

ISSN: 2319-8753

Vol. 2, Issue 7, July 2013

# Region Based Scheduling With Multiple Mobile Robots for Data Collection Strategies in Wireless Sensor Networks

V. Karthik,

Assistant professor, Department of ECE, Sri Krishna College of Engineering and Technology, Coimbatore, India

Abstract: Data collection process is one of the important aspects in the design consideration for future analysis in wireless sensor networks. Energy consumption by parent node increases due to continuous forwarding of sensed data from their respective child nodes especially in the tree based topology. Once the energy in the parent nodes was completely drained off, some of the child nodes get isolated/ partitioned from the sink node. The proposed data collection method involves deployment of multiple mobile robots whose responsibility is to collect the data from the nodes whose energy is below the threshold value. Navigation of mobile robots to collect the data from partitioned nodes usually achieved by time and location based strategies. In proposed hybrid scheduling, the navigation of mobile robots scheduled by both the combination of time and location based approaches with multiple region scheduling. In large network scenario, the mobile robot gets more burdens due to its more responsibilities to visit all partitioned nodes. So the entire scenario is divided in to different regions and the deployment of multiple mobile robots is based on the requirements. Therefore, the efficiency of sensed data collected by the base station or sink node from partitioned/islanded WSN is improved doubly using multiple mobile robots. Through simulation under the environment of NS-2 simulator, the results from various aspects show that proposed multiple mobile robots can improve the performance of collecting the sensed data in large-scale sensing fields and also it improves the lifetime of the sensor nodes.

Keywords: Multiple mobile robots, Wireless Sensor Network, Data collection process, Region Based approach, Hybrid Scheduling.

### I. INTRODUCTION

Wireless Sensor Networks (WSNs) mechanism is quite simply applicable to a variety of fields. It is based on smaller nodes, radio transceiver, and battery. The wireless sensor networks perform function in autonomous manner in the spatial field to get accurate values. Wireless Sensor Networks (WSNs) are a relatively new application in the network which provides high quality monitoring for large geographical areas with relatively inexpensive equipment. The technology involves deploying a large number of small, inexpensive nodes over the area. Each node is equipped with one or several sensors with a short range radio. The challenges in WSN include processing power, transmission bandwidth, memory, battery etc. A sensor node needs to possess knowledge of its physical location in space. Location awareness is not only needed when reporting the geographical origin of events, but is critical in many other aspects of sensor networks as well. It can assist in routing in large scale sensor networks or be used to study the coverage properties of the network. Based on the knowledge of their own location, a group of node can discover the direction of the target movement and wakeup other nodes (which are in sleep mode to conserve power) to continue the tracking task. Furthermore, any dynamic technique must take into account the low-power constraints that govern every aspect of sensor networks. For the consideration of sensor network scenario which based on tree topology, the chid nodes gathered the sensed information and forward it to the base station through the parent node. The tree topology is for detail analysis about energy consumption by the nodes and data integration process. Energy depletion in parent node leads to dead mode then their child nodes unable to communicate with sink. So, some group of sensor nodes unexpectedly partition or left as island WSNs. Consequently, the sensed data collected by the partitioned/islanded WSNs will be discarded; therefore, the base station collects only part of the sensed data, which are collected by those sensor nodes seen by the base station. To alleviate this difficulty, a mobile robot (MR) is employed to assist in collecting data in partitioned/islanded WSNs and to bring collected sensed data back to the sink. The locations of partitioned/islanded WSNs are obtained by the global-based approach (GBA) and the local-based approach (LBA), Reference [1]. The difference between these two control approaches is based on the threshold energy of the sensor node that results in the partitioned/islanded WSN. GBA gives the indication of threshold of energy level breakdown, and then it is followed by LBA once the energy is drained off and even there is no control message forward to the sink. This indication can be issued to prolong the lifetime of a sensor node by shuttling the Mobile Robot (MR) to the desired locations. MR is nothing but sensor node with mobility which having capability to collect the data from child nodes



ISSN: 2319-8753

Vol. 2, Issue 7, July 2013

whose parent energy level is below the threshold value. Once the locations of the partitioned/islanded WSN are determined, navigation strategies can be scheduled.

## II. PARTITIONED WSN

Consider the sensor network scenario with tree based topology which having one sink node/ base station with four parent nodes. Each parent node having link to one or more child nodes as shown in figure 1.

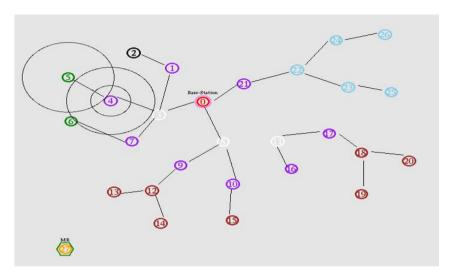


Fig.1: Example of tree based WSN

In the above figure Node 0 is sink node and node 3, 8, 11, and 21 are parent nodes. Their corresponding child nodes are shown through the link as shown in Fig 1. Consider energy of node 11 is drain off entirely which result in partitioned WSN, node 11, 16, 17, 18, 19 and 20 are set of sensor nodes in partitioned WSNs. In partitioned network sensed data from other nodes are temporary collected by previous node of the parent node. After mobile robot visit the parent node, MR gets the gathering information from that pervious node of parent node in partitioned network. For example consider partitioned network nodes 11, 16, 17, 18, 19 and 20. In this node 11 is dead node. So, sensed data from 17, 18, 19 and 20 nodes are temporary collected by node 16 which is previous node of the parent node. After mobile robot visit the node 11, MR gets the gathering information from node 16 in that partitioned network. Furthermore, thresholds of energy of the senor node are defined by two factors named as near death node and death node. Node 27 is mobile robot (MR). The radio range of sensor nodes 4 and 5 is shown in the above figure 1. Mobile robots are navigated to the desired location by the sink node based on identifying partitioned/isolated locations. The desired locations are obtained by the two approaches namely global based and local based approaches, Reference [1].

# III. SINGLE MOBILE ROBOT

Energy consumption by parent node increases due to continuous forwarding of sensed data from their respective child nodes. Parent nodes like near death node and death nodes locations will be found with the help of GBA and LBA. The partitioned WSNs can be identified without difficulty, and the related information, location, and time, can be collected by the sink of the WSN. However, the status of sensor nodes in the WSN changes from time to time. Navigation of mobile robot by three phases the initial phase, the collection phase, and the return phase. During the initial phase, the MR needs to communicate with the sink to gather sensed information, including geographic locations and time, of the death node and near death node, to determine which sensor node will be visited first, and to clear all the sensed data that have been sent to the sink for a fresh run. During the collection phase, the MR will collect the sensed data and control packets, as needed, from the local sinks.

When the control packets have been collected and updated, the information of the death node and near death node will be stacked. During this phase, the MR will compute the next sensor node visit according to the pre-designated navigation strategies, and whether the sensor nodes with the status of death node and near death node have been visited yet. For example, during the initial phase, the sink knows only that the WSN has three partitioned WSNs, 3, 8, and 11. Assuming that the first visiting partitioned WSN is 11, and partitioned WSNs 3 and 8 occurred while the MR was in the collection phase, the MR will determine the next sensor node to visit after collecting the required information from the local sink of 11. Thus, after re-computation by the MR, the partitioned WSN 3 will be visited next by the MR, etc. The return phase indicates that the sink has collected sufficiently sensed data and control packets for returning to the sink. During this phase, the sink will obtain the sensed data and information from the MR to update the death node and near death node tables for the next run of the MR. With the information of the partitioned WSNs, the MR is applied as a



ISSN: 2319-8753

Vol. 2, Issue 7, July 2013

mobile sink to the locations of the partitioned WSNs and collects sensed data and control packets to return to the sink. In this section, navigation strategy is proposed hybrid scheduling which is combination of location-based scheduling (LBS) and Time based scheduling (TBS).

# A. Time-Based Scheduling

Time-based scheduling (TBS) is based on the time a node becomes the status of death node and near death node. For example the MR will visit nodes given based on that death time as following

The death time of Node 3 = 13.514967 sec,

The death time of Node 8 = 11.667856 sec,

The death time of Node 11 = 14.64585 sec.

Fig. 1 shows that nodes 3, 8, and 11 are denoted as death node and the values of Death time for each node are in the order of node 8 < node 3 < node 11. Considering above death time of parent nodes, node 8 is first death node or going to dead node (near death node) before node 3 and node 11. So, the mobile robot visit node 8 first and then MR visit node 3 and node 11 for data gathering process.

## **B.** Location-Based Scheduling

In most situations, the distance between the death node and the sink of the WSN is considered. Thus, location-based scheduling (LBS), based on the distance between the sink and the death node and near death node, is essential. LBS is set to command the MR to visit the nearest the death node and near death node first to collect required information. The Euclidean distance formula calculates the distance between the sink and the location of the death node and near death node. For example, distance between sink and the dead node/near dead node as follows

Distance between sink and node (3) = 200,

Distance between sink and node (8) = 235,

Distance between sink and node (11) = 377,

Fig. 2 shows that the distances of nodes 3, 8 and 11 between the sink are in the order of distance (3) < distance (8) < distance (11). Node 3 is less distance to the sink, when comparing distance between parent node and sink. So, the mobile robot visit node 3 first and then MR visit node 8 and node 11 for data gathering process. The mobile robot visiting parent nodes based on the priority of the distance.

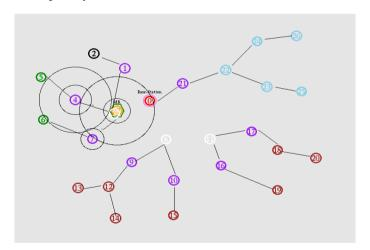


Fig.2. Example of Location based scheduling that MR visits first dead node

Fig.2. shows that MR visits first dead node based on Location based scheduling. The distance between dead node 3 and sink node 0 is 200 calculated by the Euclidean distance formula. Similarly, Fig.3 shows that MR visits second dead node based on Location based scheduling.

The distance between dead node 8 and sink node 0 is 235 calculated by the Euclidean distance formula. After visiting all dead nods finally MR reach sink and bring back the gathered data to sink node. Then next round again it will find dead nodes and then MR visit partitioned nodes. Similarly MR gathering sensed information.





Vol. 2, Issue 7, July 2013

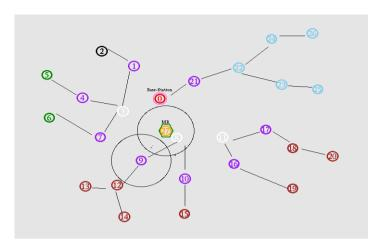


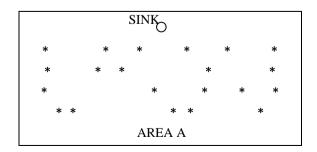
Fig.3. Example of Location based scheduling that MR visits second dead node IV. MULTIPLE MOBILE ROBOT

Large scale network have more number of nodes with more dead nodes. Single mobile robot cannot manage all death nodes. So we required multiple mobile robots for data collection process in large area network. Navigation of multiple mobile robots is done by new proposed strategy called hybrid based approach. Hybrid Based Scheduling (HBS) is combination of both TBS and LBS. If there is more number of nodes is failure in the network, multiple robots used for separate partition in order to collect data. In this HBS module the mobile robot retrieves location of death node from sink, based on the death nodes distances from sink the Mobile robots visit those partition dynamically. It will also visit those partition based on distance between itself (MR) and death node. This HBS approach is combination of both TBS and LBS with multiple mobile robots.

## A. Region-Based Approach

Mobile robot is generated to collect the information from partitioned/isolated child nodes. Single mobile robot navigation method is insufficient and may leads to increase the burden of MR for the large network scenario. To avoid this deficiency multiple mobile robot can be used. In this approach two or more mobile robots are generated. For the large network analysis, multiple mobile robot is effective but there may conflict that where to collect the data in the available area. So the entire network is sub-divided in to regions in which mobile robots are allotted to collect data from pre -defined regions. This method helps for multiple robots implementation by region based approach with hybrid based scheduling (HBS). The regions are assigned based on available nodes in the network. Mobile Robots are generated based on allocated regions.

Consider the network with one base station (sink) and many sensor nodes that are deployed in tree based structure. Due to multiple mobile robots implementation the large scale sensor nodes are grouped into some regions called AREAs. Sensor network is separated into 3 groups that are AREA A, AREA B, AREA C as shown in Fig 4.1 In this method the time taken to reach the collected data from in death chid to the sink increases. In the region based approach the multiple mobile robots are deployed per region to accumulate the sensed data from the parent nodes whose threshold of energy is very low. For the consideration of fig 4.1 the entire region is formed in to 3 AREAs. So here we required 3 mobile robots for data collection process. These mobile robots have high radio rang for contact nearest mobile robot. So the sensed information passes through one mobile robot to another finally mobile robot which is nearest of sink node bring back sensed data to sink node. The MR designed in such a way that it moves horizontally across the network in straight path at both direction as shown in fig 4.2.







Vol. 2, Issue 7, July 2013

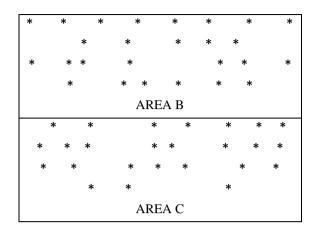


Fig 4.1 sensor network which separated as three areas

The MR is dedicated to collect the data from the parent nodes whose threshold of energy is very low. The collected data's from mobile robots forwarded to sink through another mobile robot which located before it. In this AREAs there may be a chance to two MRs visit same dead node due to this region separation. So single AREA is separated as 2 regions as shown in Fig 4.3. In Fig 4.3 MR 1 collects sensed data from REGION 1 and 2. Similarly MR 2 and 3 visit REGION 4 &5 and REGION 7&8 respectively. Here MR1 and MR 2 both may visit some nodes which are between REGION 2 and REGION 4 (REGION 3) due to coverage of both robots. In REGION 3 nodes can be visit by MR 1 (or) MR 2.

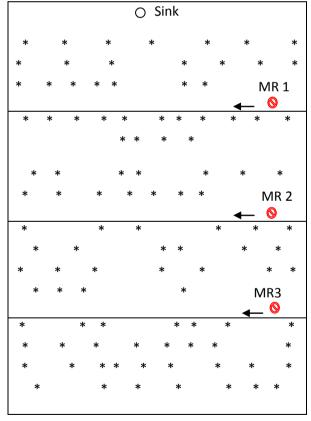


Fig 4.2 mobile robot moving lines in corresponding sensor areas

If suppose MR 1 visit particular dead node in REGION 3 then it will inform to nearest MR (MR 2) to avoid visit the same node by both MR 1 and MR 2. Similarly when MR 2 visit REGION 3 it inform vice versa. In Fig 4.3 red line indicate the moving path of mobile robots (MRs). MR 1, MR 2, MR 3 covers for visit the dead nodes/near dead nodes in the AREAs A, B, C respectively.





#### Vol. 2, Issue 7, July 2013

Fig 4.3 shows totally 8 regions are available. Those regions are visit by various mobile robots (MRs). Some regions may visit by more than one MR due to sharing of the regions. Type of region and mobile robots based on sharing of region are given by the tables as follows.

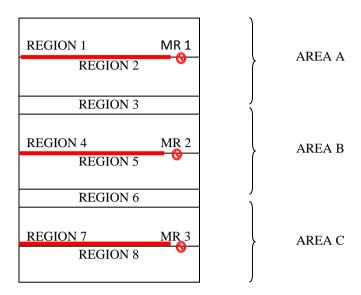



Fig 4.3 Region based scheduling

Table 1: classifications of regions with mobile robots

Regions	Visiting Mobile	Region Type
	Robots	
1	MR1	non shareable
2	MR1	non shareable
3	MR 1, MR 2	shareable
4	MR 2	non shareable
5	MR 2	non shareable
6	MR 2, MR 3	shareable
7	MR 3	non shareable
8	MR 3	non shareable

Based on our requirement we can modify the region shape. For example the sink is placed center of all sensor nodes means we can separate the network in to n groups or 'N' region. 'N' denotes number of regions that based on numbers of nodes. We need 'N' number of mobile robots for visiting 'N' regions. Consider the Fig 4.4. In this method the entire network is split into 4 regions and 4 mobile robots are used to visit the partitioned network from their corresponding region only. MR 1, MR 2, MR 3 and MR 4 visit the partitioned network in the REGION 1, REGION 2, REGION 3 and REGION 4 respectively. Regions are separated by using angular method. Here total area is separated as 4 regions by using angular method (360 degree angle is separated into 4 region by the sink and we get the following 4 regions) as shown in figure 4.4.







Vol. 2, Issue 7, July 2013

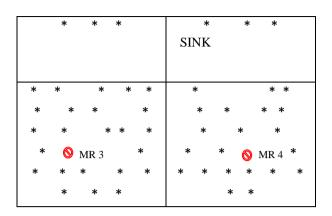


Fig 4.4 Angular based scheduling

## V. SIMULATION RESULTS

To observe the effectiveness of the control approaches and navigation strategies, first, the impact of navigation strategies versus control approaches will be studied to have an overall understanding of the performance. The performance index based on the delivery rate, distance travelled by the MR, overhead (in terms of control packet transmitted), and sensed data transmitted will be conducted. Next, the execution time will be studied for the effectiveness of the delivery rate of the GBA and the LBA for the three proposed navigation strategies, comparing with MR assistance and without MR assistance. The various speeds of the MR will be conducted and analyzed. In addition, the thresholds of the sensor nodes will be studied. Finally, the simulation results of the impact of the density of the sensor node will be presented. For the comparison of the impact of different navigation strategies, the general configuration of the setting is as follow:

- The simulation time is set to be 1500 sec. The number of nodes is set to be 250, distributed randomly in a predefined sensor field.
- The near-death energy and the dead energy are set to be 3 J and 1 J, respectively.
- The speed of MR is set to be 5 m/s for general application.

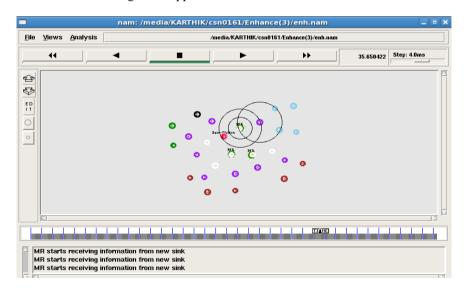


Fig 5.1 simulation scenario in ns-2 for multiple mobile robots implementation

The simulation results of delivery rates based on the *GBA* and the *LBA*, respectively. Three scheduling strategies, *TBS*, *LBS* and *HBS* presented. Due to the setting of the near-death node of the *GBA*, it is clear that the overall condition of the WSN can be monitored by the sink. Here 3 MR visit the dead nodes based on the hybrid moving based scheduling which combination of both Location based and Time based scheduling.

Distance between sink and node (3) = 256Distance between sink and node (8) = 328





Vol. 2, Issue 7, July 2013

Distance between sink and node (9) = 457Distance between sink and node (11) = 441Distance between sink and node (17) = 584Distance between sink and node (21) = 166

Mobile robot data collection order based on HBS as follows

MR1 visits the node-3, 8 MR2 visits the node-9, 11 MR3 visits the node-17, 21.

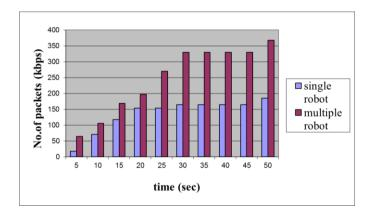


Fig5.2 Throughput Comparison with single and multiple mobile robots

When multiple mobile robots are used, the data collection process makes high throughput. When single mobile robot is used for data collection, more energy is required for visiting partitioned network. Multiple mobile robots makes high throughput. Lifetime of the partitioned network is improved by using multiple mobile robots.

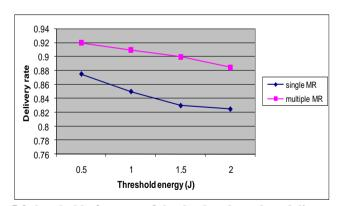


Fig 5.3 threshold of energy of the dead node vs data delivery rate

Delivery rate is decreased when energy reduced. Delivery rate is calculated for collecting sensed data by single and multiple mobile robots.





Vol. 2, Issue 7, July 2013

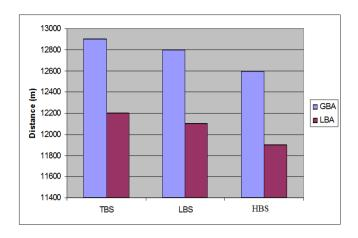


Figure 5.4 Distance with different navigation strategies

The mobile robot visits the partitioned network by moving. The travelling distance of the mobile robot is calculated and it's compared with all techniques. The travelling distance of mobile robot in HBS method is lesser than the other two techniques. So the efficiency of the data collection process is incensed in multiple mobile robot implementations.

The comparison of navigation strategy is given in fig 5.5. The packet delivery ratio is calculated by the ratio between data sensed by sink plus data sensed by mobile robot to that sensed data by all nodes. In HBS the packet delivery for data collection is higher than other two techniques

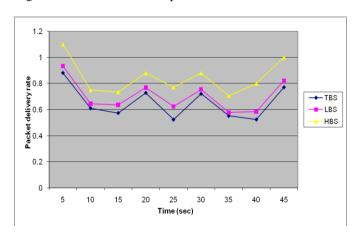


Figure 5.5 Comparison of packet delivery ratio

# VI. CONCLUSION

Hybrid moving based scheduling strategy for data collection process is improved lifetime of the network. For large coverage area and more number of nodes failure in the network, multiple mobile robots used for separate partition in order to collect data. This multiple robot implementation is done by region based approach and angular based algorithm. The performance of the proposed strategy is shown to have improved using multiple MR in a WSN. The experimental results showed that the proposed algorithms the efficiency of sensed data collected by the base station in partitioned/islanded WSN is improved doubly using multiple mobile robots. The proposed mobile robot data collection is analyzed by using multiple mobile robots, in case of more number of node failures in large scale network.

## A. Future Work

The clustering formation reduces the number of dead nodes in the partitioned network. The partitioned nodes are converted to clustering after that the cluster head collects the sensed data to communicate with mobile robot. Due to this process the numbers of dead nodes are decreased in the partitioned network.



ISSN: 2319-8753

Vol. 2, Issue 7, July 2013

#### References

- [1] Tzung-Cheng Chen, Tzung-Shi Chen, "On Data Collection Using Mobile Robot in Wireless Sensor Networks", IEEE transactions on systems, man, and cybernetics.
- [2] A. Ababnah and B. Natarajan, "Optimal control-based trategy for sensor deployment," IEEE Trans. Syst., Man, Cybern. A, Syst., Humans, vol. 41,no. 1, pp. 97–104, Jan. 2011.
- [3] Kazuyuki and Morioka, "Human-Following Mobile Robot in a Distributed Intelligent Sensor Network", IEEE transactions on industrial electronics, vol. 51, no. 1, February 2004.
- [4] Junji Takahashi, Takuya Yamaguchi, Kosuke Sekiyama, and Toshio Fukuda "Communication Timing Control and Topology Reconfiguration of a Sink-Free Meshed Sensor
- Network With Mobile Robots" IEEE/ASME transactions on mechatronics, vol. 14, no. 2, April 2009.
- [5] K. Dasgupta, K. Kalpakis, and P. Namjoshi, "An efficient clustering-based heuristic for data gathering and aggregation in sensor networks," in Proc. IEEE WCNC, New Orleans, LA, Mar. 2003, vol. 3, pp. 1948–1953.
- [6] Jong-Moon Chung, Yeonghun Nam, Kyucheol Park, and Hyoung Jun Cho, "Exploration Time Reduction and Sustainability Enhancement of Cooperative Clustered Multiple Robot Sensor Networks", IEEE transaction on Network May/June 2012.
- [7] S. Ganeriwal, A. Kansal, and M. B. Srivastava, "Self-aware actuation for fault repair in sensor networks," in Proc. IEEE Int. Conf. Robot. Autom., New Orleans, LA, May 2004, vol. 5, pp. 5244–5249.
- [8] Y. Gu, D. Bozda g, E. Ekici, F. Özgüner, and C. Lee, "Partitioning based mobile element scheduling in wireless sensor networks," in Proc. 2<sup>nd</sup> Annu. IEEE Commun. Soc. Conf. SECON, Santa Clara, CA, Sep. 2005, pp. 386–395.
- [9] S. Jain, R. C. Shah, W. Brunette, G. Borriello, and S. Roy, "Exploitingmobility for energy efficient data collection in wireless sensor networks," Mobile Netw. Appl. (MONET), vol. 11, no. 3, pp. 327–339, Jun. 2006.
- [10] L. Li and J. Y. Halpern, "A minimum-energy path-preserving topologycontrol algorithm," IEEE Trans.Wireless Commun., vol. 3, no. 3, pp. 910–921, May 2004.
- [11] C.-H. Lin and C.-T. King, "Sensor-deployment strategies for indoor robot navigation," IEEE Trans. Syst., Man, Cybern. A, Syst., Humans, vol. 40, no. 2, pp. 388–398, Mar. 2010.
- [12] J. Luo and J. P. Hubaux, "Joint mobility and routing for lifetime elongation in wireless sensor networks," in Proc. 24th Annu. Joint Conf. IEEE Comput. Commun. Soc., Miami, FL, Mar. 2005, vol. 3, pp. 1735–1746.
- [13] H. Luo, J. Luo, and Y. Liu, "Energy efficient routing with adaptive data fusion in sensor networks," in Proc. Workshop Discr. Algorithms Methods MOBILE Comput. Commun., Cologne, Germany, Sep. 2005, pp. 80–88.
- [14] A. Savvides, C.-C. Han, and M. B. Srivastava, "Dynamic fine-grain localization in ad hoc networks of sensors," in Proc. 7th Annual ACM/IEEE Int. Conf. Mobile Comput. Netw. (Mobicom), Rome, Italy, Jul. 2001, pp. 166–179.
- [15] J.-P. Sheu, C.-C. Chang, K.-W. Lo, and C.-W. Deng, "Design and implementation of a navigation system for autonomous mobile robots," Int. J. Ad Hoc Ubiquitous Comput., vol. 6, no. 3, pp. 129–139, Aug. 2010.
- [16] R. C. Shah, S. Roy, S. Jain, and W. Brunette, "Data MULEs: Modeling a three-tier architecture for sparse sensor networks," in Proc. IEEE Workshop
- SNPA, Anchorage, AK, May 2003, pp. 30-41.
- [17] VINT Project, The Network Simulator—Ns-2, Jan. 2009. [Online]. Available: http://www.isi.edu/nsnam/ns/
- [18] Z. M. Wang, S. Basagni, E. Melachrinoudis, and C. Petrioli, "Exploiting sink mobility for maximizing sensor networks lifetime," in Proc. 38<sup>th</sup> HICSS, Big Island, HI, Jan. 2005, pp. 287a–287a.
- [19] W.Wang, V. Srinivasan, and K. C. Chua, "Using mobile relays to prolong the lifetime of wireless sensor networks," in Proc. 11th Annu. Int. Conf.Mobile Computer Network, Cologne, Germany, Aug. 2005, pp. 270–283.
- [20] B. Yuan, M. Orlowska, and S. Sadiq, "On the optimal robot routing problem in wireless sensor networks," IEEE Trans. Knowledge Data Eng., vol. 19, no. 9, pp. 1252–1261, Sep. 2007